METROPOLITAN TRANSIT AUTHORITY OF HARRIS COUNTY, TEXAS

METRO ON THE MOVE Texas Association of Environmental Professionals November 21, 2019

CHAIR CARRIN PATMAN







METRONow





METRO SERVICES FY2019



Total Ridership

Local Service

Park & Ride

Light Rail

115.1 million rides

59.4 million rides

7.8 million rides

18.6 million rides



METROLift

2.1 million rides

METRO Star Vanpool

1.8 million rides

HOV/HOT Lanes

25.1 million users (non-bus)

MPD

TranStar



RIDERSHIP ON THE MOVE

12% FIXED-ROUTE RIDERSHIP INCREASE (FY2012 – 2019)





WORK TRIPS ON METRO DURING PEAK PERIODS

Downtown Houston



Galleria Area



Texas Medical Center



Source: METRO's Long Range Travel Model, calibrated to 2017 ridership data



FINANCIAL MANAGEMENT

FY2020 Budget	
Operating	684.0
GMP Transfer	186.5
Capital	330.5
Debt Service	131.5

\$1,332.5 (in millions)



Conservative Sales
Tax Assumptions
(reduced Dr. Gilmer's
projections by 1% for 2019)

\$ Prudent Reserves



Aa2 Rating



AAA Rating



Sound financial practices, openness, and transparency





"The Metropolitan Transit Authority of Harris County has shown a true commitment to Texas taxpayers." Texas Comptroller Glenn Hegar



Excellence in Financial Reporting

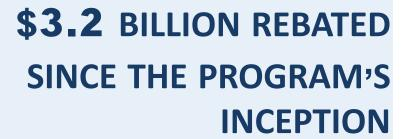


'A' for Spending Transparency



GENERALMOBILITY PROGRAM












METRO EMBRACES INNOVATIVE SOLUTIONS



Autonomous Vehicles



Platooning Buses on HOV Lanes





Bus Rapid Transit (BRT)



AV Pilot - TSU



METRO App



Electric Buses















- METRO TRIP App
- · Next Bus Arrival Texting
- Wi-Fi on-board pilot coming May 2019

Cutting Edge

- Autonomous circulator
- My Stop Technology Bluetooth beacon
- Digital signage
- On-board infotainment

Partners

- Chair of Team Houston, Texas Innovation Alliance
- Houston Exponential
- Greater Houston Partnership
- COH Mobility Working Group
- Texas Technology Task Force
- Transportation 4 America-Smart Cities/Smart Cities Collaborative
- Station Houston
- Research partners: UH, TSU, UT and Texas A&M





METRONext



2040

HOUSTON REGION FORECAST



2040
HOUSTON REGION ESTIMATED PROJECTIONS

50% population increase in METRO service area

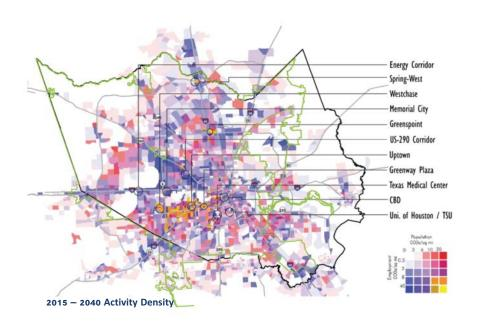
10M people in the region

4.5M jobs in the region

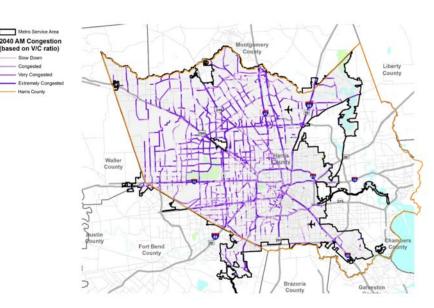
H-GAC Population and Employment Forecasts, 2017



WHAT ABOUT TRAVEL?



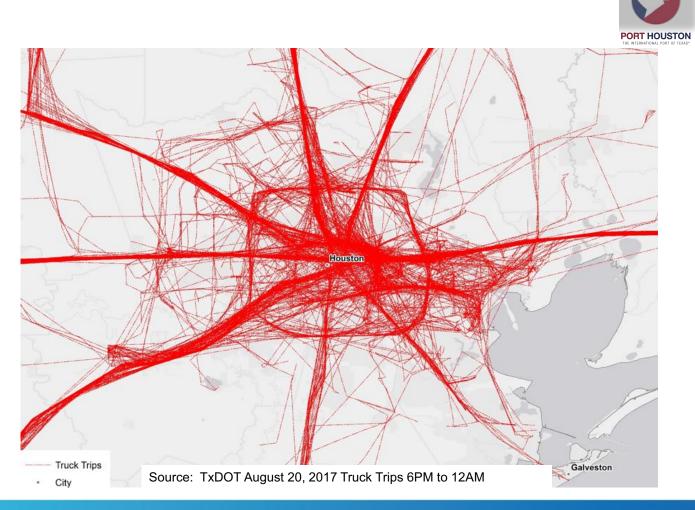
INCREASED DENSITIES WITHIN
THE URBAN CORE AND HIGH
GROWTH AREAS IN THE
NORTH, WEST AND
SOUTHWEST



EXISTING AND FUTURE CONGESTION ON ROADWAY NETWORK




FREIGHT TRUCKS IMPACTING MOBILITY



KEY GOALS THE METRONEXT MOVING FORWARD PLAN

- MORE WAYS TO GET AROUND
- EASE TRAFFIC
- SUPPORT VIBRANT COMMUNITIES

- RETURN ON INVESTMENT
- **FUTURE-PROOF SYSTEM**
- BUILD UPON EXISTING INVESTMENTS





METRONEXT YOU SPOKE. WE LISTENED.


JUNE 2017 - AUGUST 2019

54METRO community open houses and public meetings

90meetings with elected officials in the METRO service area

450+
community locations
where METRONext
information has been
distributed

1200+
community events,
meetings and speaking
engagements





METRONEXT FINANCIALS & GENERAL MOBILITY

Key financial assumptions

FUNDING SOURCES:

\$3.5B in bonding authority

- + FEDERAL GRANTS
- + LOCAL FUNDS

GENERAL MOBILITY PROGRAM EXTENDED THROUGH 2040

Debt issued as necessary based on financial realities at time of issuance and under restrictions in covenants

Repaid by existing sales tax revenues, based on Dr. Bill Gilmer's projections (Institute for Regional Forecasting, Bauer College of Business)

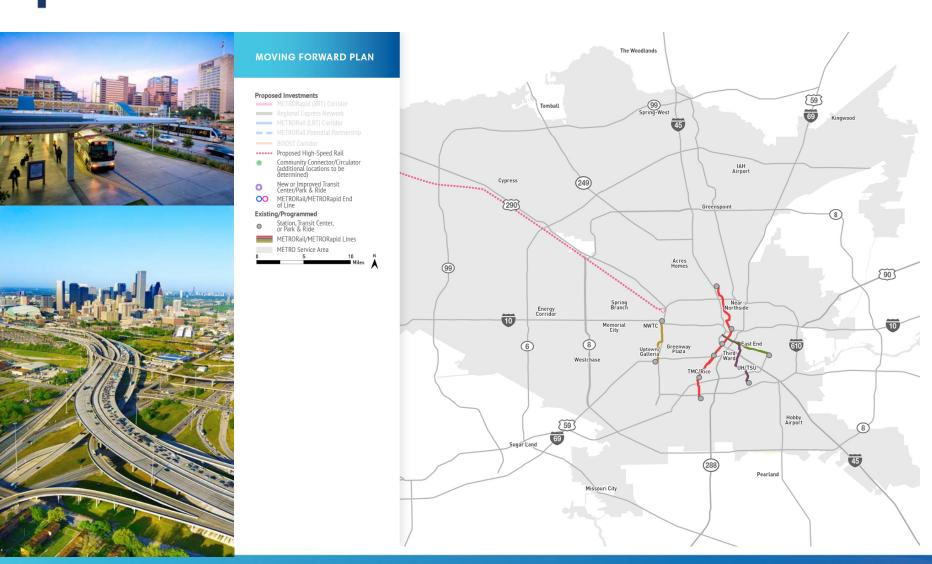
NO TAX





METRONEXT

EXISTING METRORAIL & UPCOMING METRORAPID



METRONEXT METRORAPID



MOVING FORWARD PLAN

Proposed Investments METRORapid (BRT) Corridor Regional Express Network

METRORail (LRT) Corridor
METRORail Potential Partnership

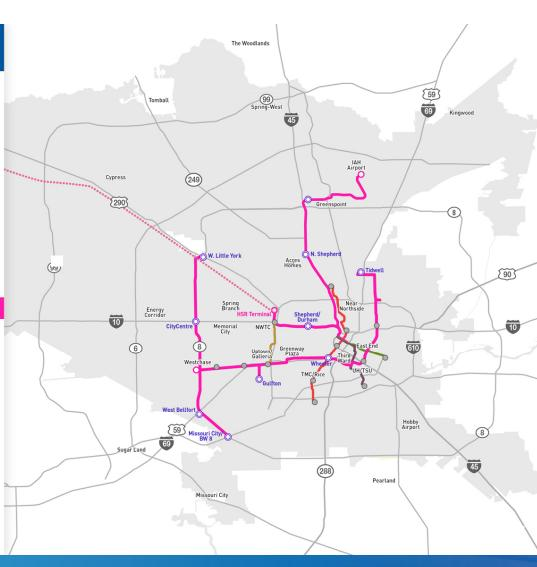
- Proposed High-Speed Rail
 Community Connector/Circulator (additional locations to be determined)
- New or Improved Transit
 Center/Park & Ride
 METRORail/METRORapid End

Existing/Programmed

- Station, Transit Center, or Park & Ride
- METRORail/METRORapid Lines
 METRO Service Area

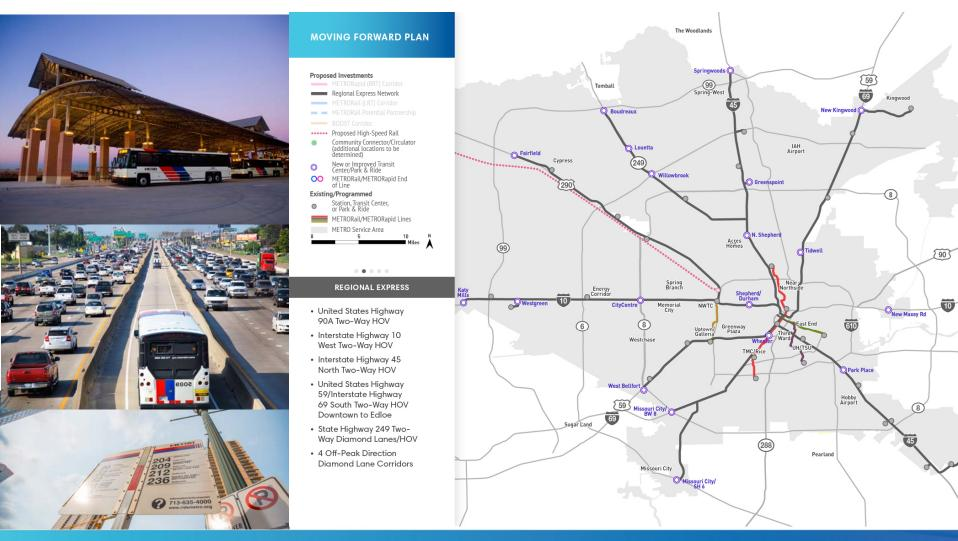
METRORAPID (BRT)

- Interstate Highway 45
 North to George Bush
 Intercontinental Airport
 and Greenspoint
- Inner Katy Corridor to Northwest Transit Center / Proposed High Speed Rail / Uptown
- University Corridor between Westchase and Tidwell
- Uptown Corridor extension to Gulfton
- West Houston Corridor between West Little York Park & Ride and Missouri City





METRONEXT REGIONAL EXPRESS



METRONEXT METRORAIL



MOVING FORWARD PLAN

Proposed Investments METRORapid (BRT) Corridor Regional Express Network

METRORail (LRT) Corridor

METRORail Potential Partnership

BOOST Corridor
Proposed High-Speed Rail

 Community Connector/Circulator (additional locations to be determined)

New or Improved Transit
Center/Park & Ride
METRORail/METRORapid End
of Line

Existing/Programmed

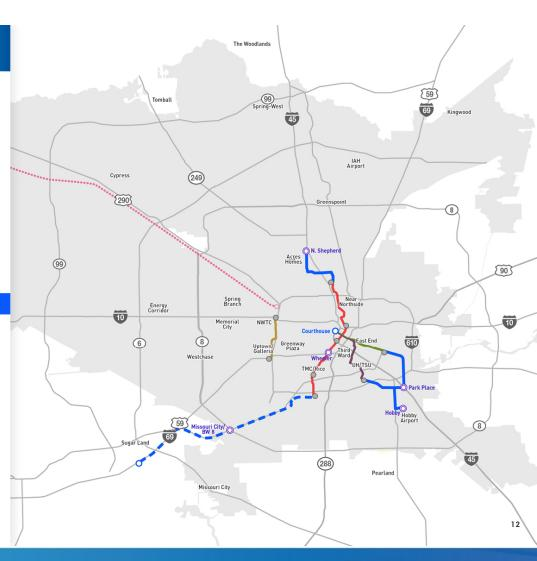
 Station, Transit Center, or Park & Ride

METRORail/METRORapid Lines
METRO Service Area

5 10 Miles

METRORAIL (LRT)

- Connecting the Green Line and Purple Line and extending the combined lines to William P. Hobby Airport
- Extensions of Green and Purple Lines to the City of Houston Municipal Courthouse
- Extension of Red Line to North Shepherd





METRONEXT BOOST AND SIGNATURE SERVICE



The Woodlands **MOVING FORWARD PLAN** Proposed Investments BOOST Corridor •••• Proposed High-Speed Rail Community Connector/Circulator additional locations to be Willowbrook METRORail/METRORapid End Station, Transit Center, or Park & Ride METRORail/METRORapid Lines METRO Service Area **BOOST & SIGNATURE SERVICE** • 17 Corridors · Westheimer Signature Bus Service West Bellfort Sugar Land



Pearland

METRONEXT SYSTEM ENHANCEMENTS



MOVING FORWARD PLAN

Proposed Investments

METRORapid (BRT) Corridor

Regional Express Network

METRORail (LRT) Corridor

METRORail (LRT) Corridor
 METRORail Potential Partnership

BOOST Corridor

••••• Proposed High-Speed Rail

 Community Connector/Circulator (additional locations to be determined)

New or Improved Transit
Center/Park & Ride
METRORail/METRORapid End

Existing/Programmed

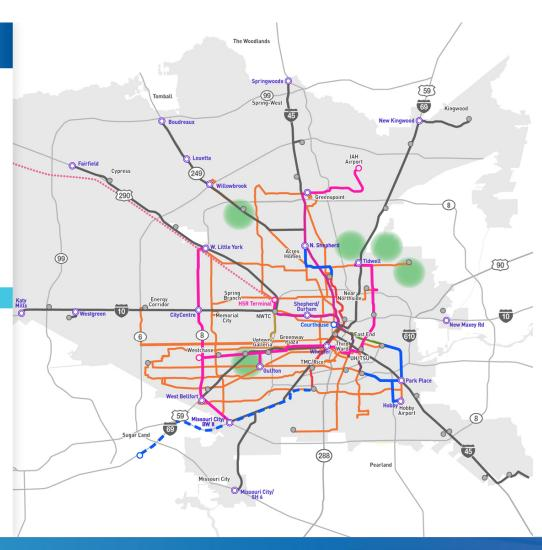
 Station, Transit Center, or Park & Ride

METRORail/METRORapid Lines

METRO Service Area
5 10
Miles

SYSTEM ENHANCEMENTS

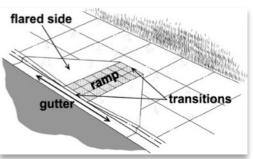
- Approximately 21 new or improved Park & Rides, and Transit centers
- Approximately 10 new Community Connectors / circulators
- Systemwide route improvements
- Bus stop enhancements, such as new shelters, accessibility upgrades, and enhanced passenger information
- · Bus Operating Facility
- Downtown, Midtown, and Texas Medical Center transit improvements
- Park & Ride service enhancements
- Accessibility and usability improvements and other investments designed to reduce barriers for seniors, the disabled and other users of METRO's transit system, including METROLift services
- Improvements to facilitate portions of a rider's trip before and after use of METRO's transit system (First Mile/Last Mile)
- Safety and security enhancements





FOCUS ON ADA COMPLIANCE









ACCESSIBILITY AND USABILITY IMPROVEMENTS



METRONEXT.ORG